RAILYARD ALTERNATIVES & I-280 BOULEVARD (RAB) FEASIBILITY STUDY PHASE I: PRELIMINARY OPTIONS ANALYSIS

San Francisco Planning Department TJPA Board Meeting – May 12, 2016



ABOUT THE STUDY

THE .

BACKGROUND: WHY THIS STUDY NOW - MAJOR PIECES OF NEW INFRASTRUCTURE PLANNED







Transbay Transit Center (under construction Jan 2016)

BACKGROUND: CALIFORNIA HIGH SPEED Rail Authority (CHSRA) — 2016 Draft Business Plan

- Silicon Valley to Central Valley
 - Operational by 2025
 - San Jose North of Bakersfield
 - \$20.7Billion Fully Funded
- Extension to San Francisco and Bakersfield
 - Operational by 2025
 - Additional \$2.9Billion
- San Francisco LA/Anaheim
 - Operational by 2029





Potential Grade-Separation of 16th Street



Potential Grade-Separation of Mission Bay Drive Source: CHSRA, 2010



WHAT MIGHT A TRENCHED STREET LOOK LIKE?





Near West Oakland Bart Station – 7th Street

MOVING CHALLENGES TO OPPORTUNITIES

STAND-ALONE PROJECTS

COORDINATE PARTNER EFFORTS

IMPROVE LOCAL AND REGIONAL CONNECTIONS

CONSIDERATION OF BENEFITS/IMPACTS

TEARS IN THE URBAN FABRIC


KNIT TOGETHER CITY FABRIC

UNPLANNED CHANGE

PLACEMAKING

e ATH & KING ST

STUDY GOALS



- Understand and coordinate the projects holistically.
- Help shape the urban environment for the public's benefit.



RAB STUDY COMPONENTS

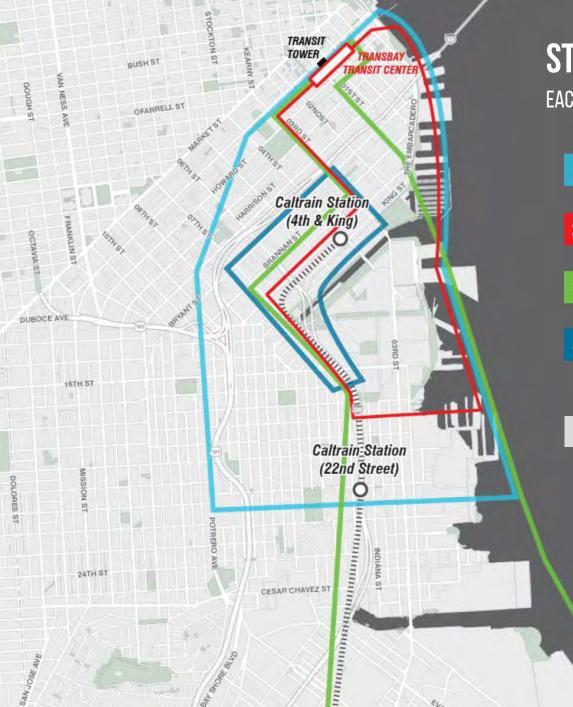
1. DOWNTOWN RAIL EXTENSION (DTX) ALIGNMENT

2. TRANSBAY TRANSIT CENTER LOOP

3. RAILYARD RECONFIGURATION/RELOCATION

4. BOULEVARD I-280

5. OPPORTUNITIES FOR THE PUBLIC'S BENEFIT



STUDY AREA EACH COMPONENT HAS ITS OWN STUDY AREA

1. DOWNTOWN RAIL EXTENSION (DTX) ALIGNMENT

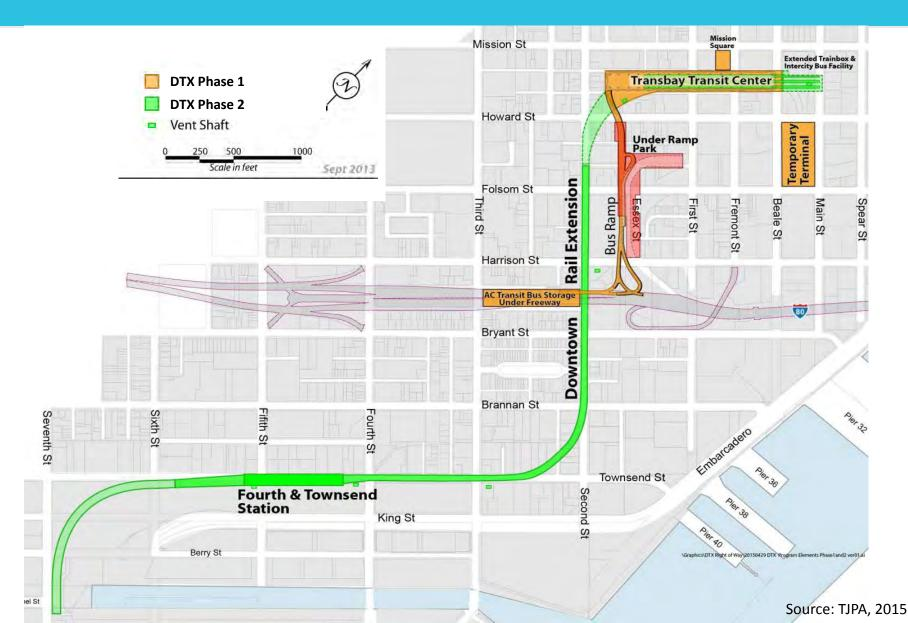
2. TRANSBAY TRANSIT CENTER LOOP

3. RAILYARD RECONFIGURATION/RELOCATION

4. BOULEVARD I-280

5. OPPORTUNITIES FOR THE PUBLIC'S BENEFIT

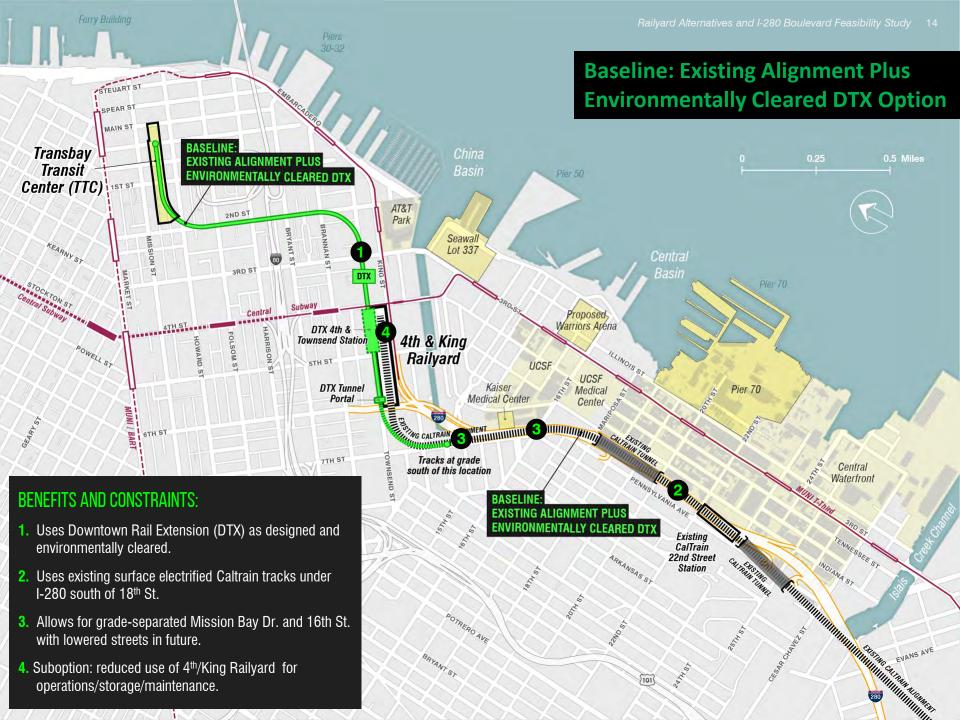
1. DOWNTOWN RAIL EXTENSION (DTX) ALIGNMENT - ANTICIPATED



1. DOWNTOWN RAIL EXTENSION (DTX) ALIGNMENT

OPTIONS FOR ALIGNMENT

- A. Baseline: Existing Alignment Plus Environmentally Cleared DTX A.2 SubOption: Reduced 4th/King footprint
- **B. Tunnel Under Existing Alignment**
- C. Pennsylvania Avenue
- **D.** Mission Bay (Third Street)



101

4. Suboption: reduced use of 4th/King Railyard for operations/storage/maintenance.

Waterfront

TENNESSEE ST

INDIANA ST

Tillennen and the PENNSYLVANIA AVE

Existing

CalTrain

22nd Street

Station

CALTRAN TUNE

XISTING ALIGNMENT

ARKANSAS ST

101

ONZ



ISTH ST

POTRERO AVE

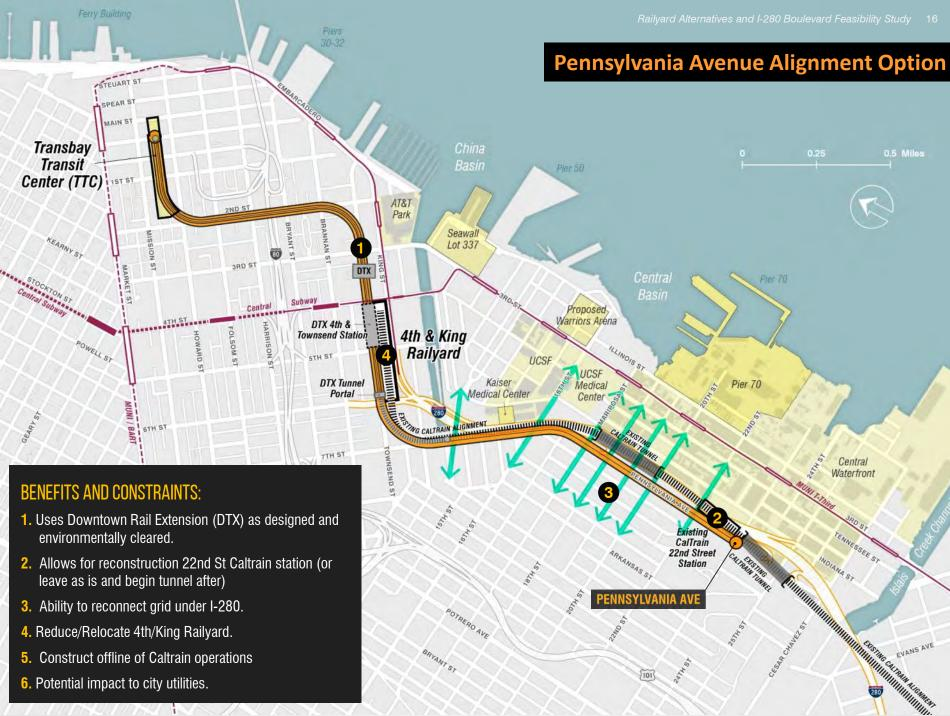
BRYANTST

ND

09TH ST

BENEFITS AND CONSTRAINTS:

- 1. Uses Downtown Rail Extension (DTX) as designed and environmentally cleared.
- 2. Grade separated Caltrain/HSR under Mission Bay Dr. and 16th St.
- 3. Ability to reconnect grid under I-280.
- 4. Reduce/Relocate 4th/King Railyard .
- 5. Requires major structural work of I-280 pillars before tunnel can be built.
- 6. Requires Caltrain to be out of service for 6+ months.



POTRERO AVE

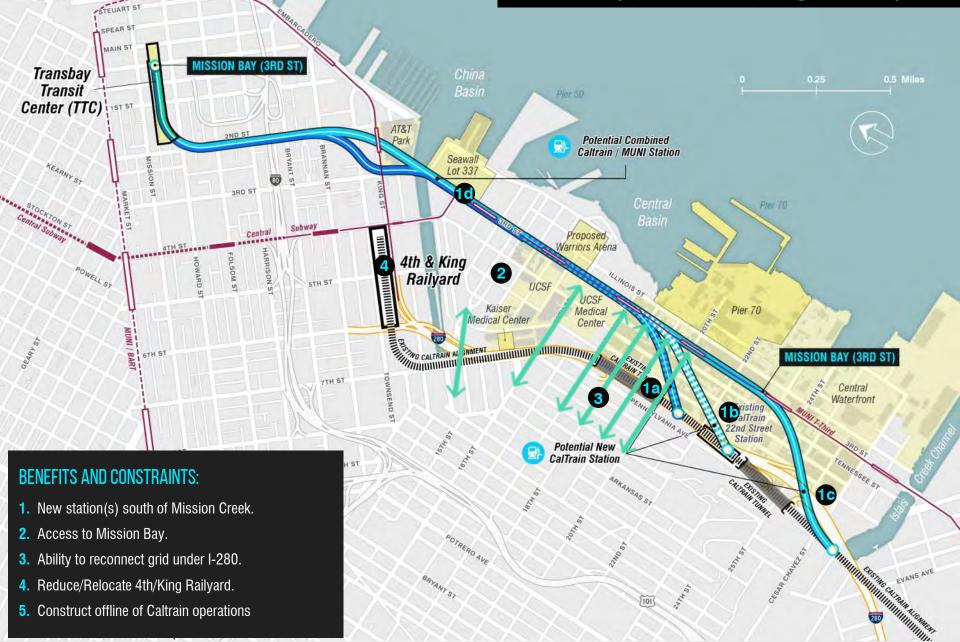
BRYANTST

5 ONZ

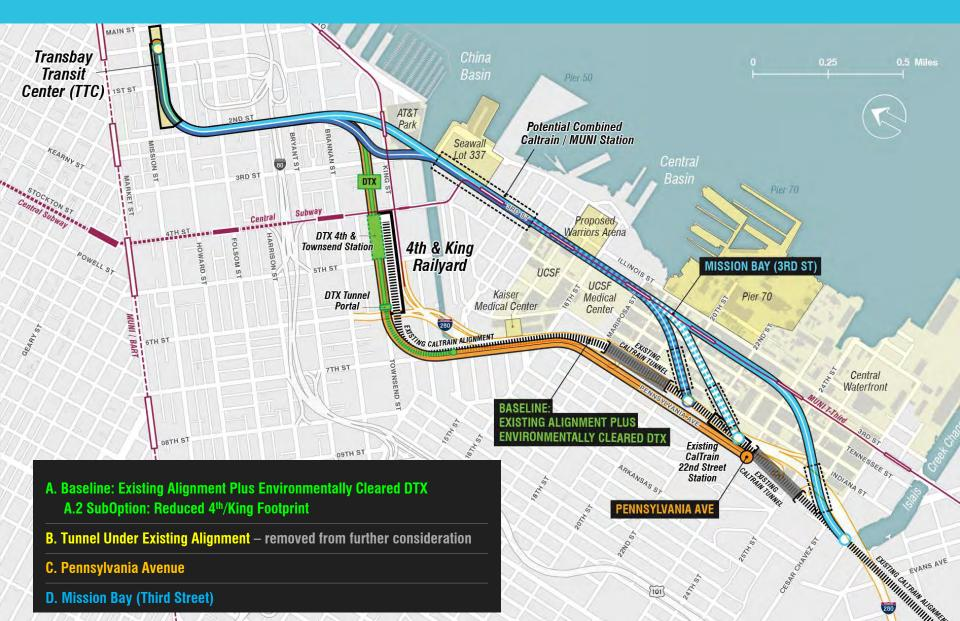
101

- 3. Ability to reconnect grid under I-280.
- 4. Reduce/Relocate 4th/King Railyard.
- 5. Construct offline of Caltrain operations
- 6. Potential impact to city utilities.

Mission Bay (Third Street) Alignment Option



1. OPTIONS FOR DOWNTOWN RAIL EXTENSION (DTX) ALIGNMENT - SUMMARY

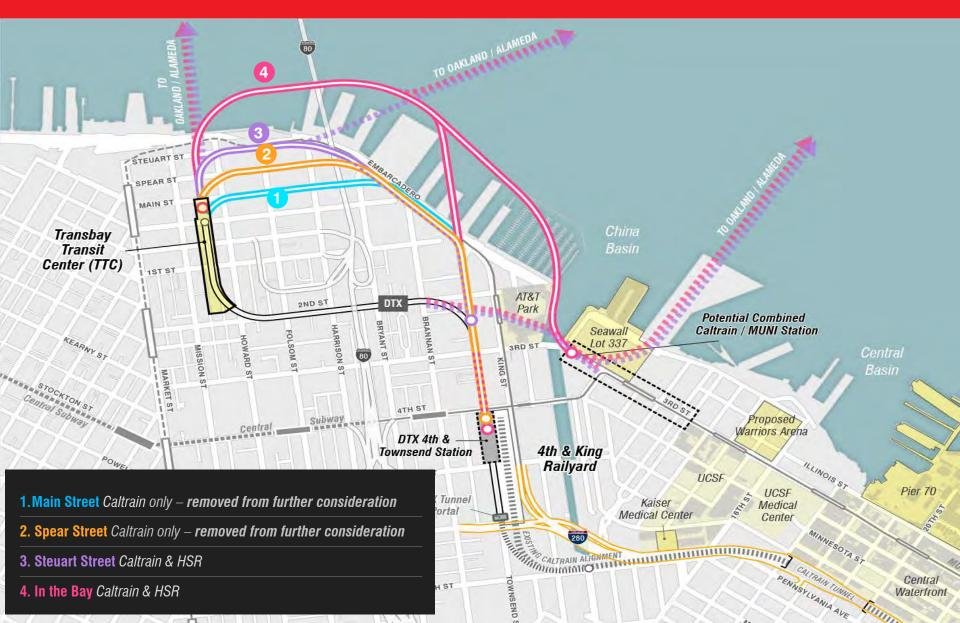


2. TRANSBAY TRANSIT CENTER LOOP

OPTIONS

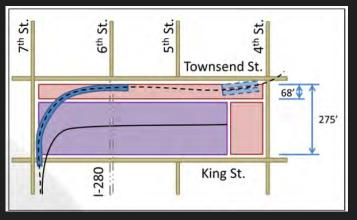
- **1. Main Street** Caltrain only
- **2. Spear Street** Caltrain only
- **3. Steuart Street** Caltrain & HSR
- **4. In the Bay** Caltrain & HSR

2. TRANSBAY TRANSIT CENTER LOOP - SUMMARY

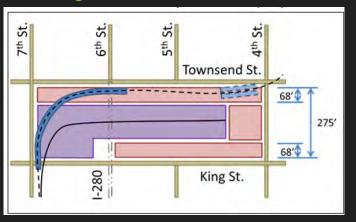


3. RAILYARD RECONFIGURATION/RELOCATION

If maintenance, storage, and operations remained at 4th/King after electrification



If maintenance and storage were relocated, but operations remained at 4th/King after electrification




2013 Caltrain completed a preliminary assessment of possible modified footprints at 4th/King at the request of San Francisco

Starting point for analysis

Assumes only Caltrain use of 4th/King

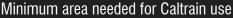
Based on anticipated maintenance, storage, and operations AFTER electrification of Caltrain (anticipated December 2020)

- Blue denotes the DTX alignment (in 2013)
- Purple denotes areas that would be needed for Caltrain use (min)
- Pink denotes areas that could be repurposed for other uses





2 (/



Available area for repurpose or other use

Source: Caltrain, 2013

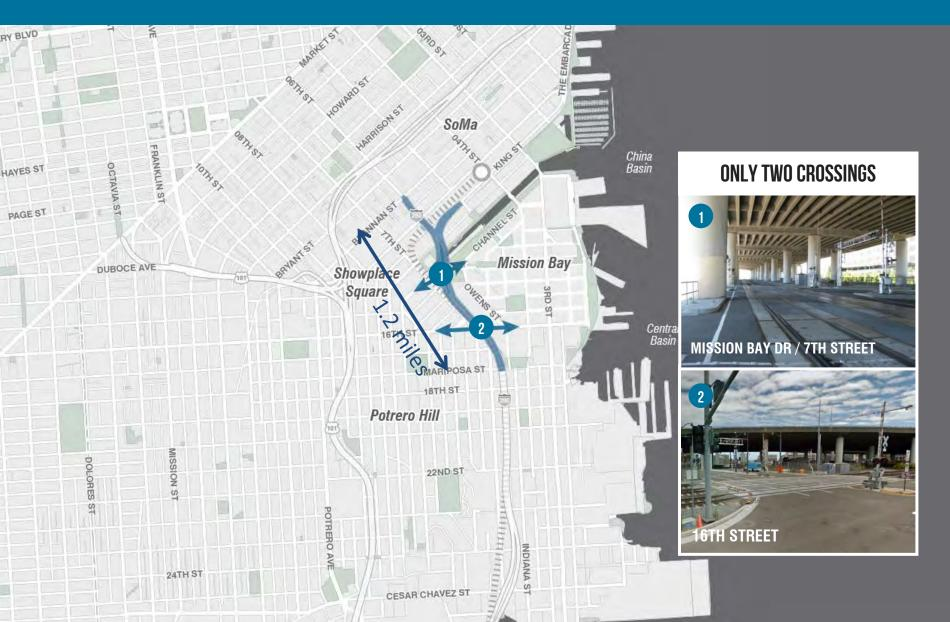
3. RAILYARD RECONFIGURATION/RELOCATION

Assessing alternatives along the Caltrain alignment

Some options can accommodate HSR train storage/ maintenance as well (co-located)

Increases non-revenue time (dead-head)

4. BOULEVARD I-280: EXISTING CONDITIONS



4. BOULEVARD I-280: SUMMARY

WHY ARE WE STUDYING?

Prioritize different modes on different streets.

Better connectivity.

Better urban form.

Continue to work with Caltrans, SFMTA, SFCTA on potential configurations

∢-->

Configurations differ depending on other component elements



4. BOULEVARD I-280: WHY WOULD WE STUDY



SUMMARY OF OPTIONS TO BE STUDIED IN PHASE II

1. DOWNTOWN RAIL EXTENSION (DTX) ALIGNMENT

- Three of the four alignment options moving forward
- Removed the "Tunnel under Existing Alignment" option

2. TRANSBAY TRANSIT CENTER LOOP

- Two of the four loop track options moving forward
- Removed the Main Street and Spear Street options


3. RAILYARD RECONFIGURATION/RELOCATION

• Continue to work with Caltrain and California High Speed Rail Authority (CHSRA) on possible reconfiguration/relocation options

4. BOULEVARD I-280

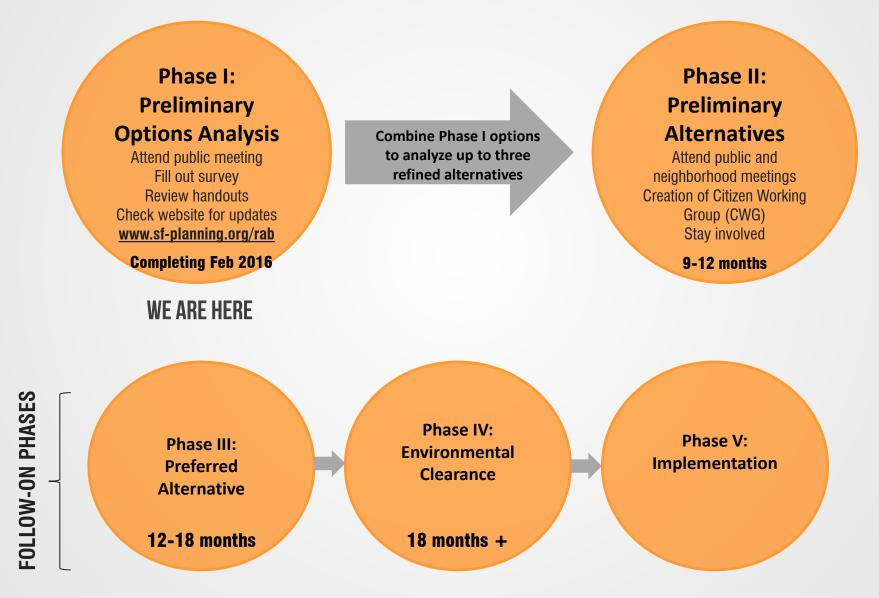
• Continue to work with Caltrans, San Francisco Municipal Transportation Agency (SFMTA), San Francisco County Transportation Agency (SFCTA) on traffic operations

OPPORTUNITIES FOR THE URBAN ENVIRONMENT



OUTREACH

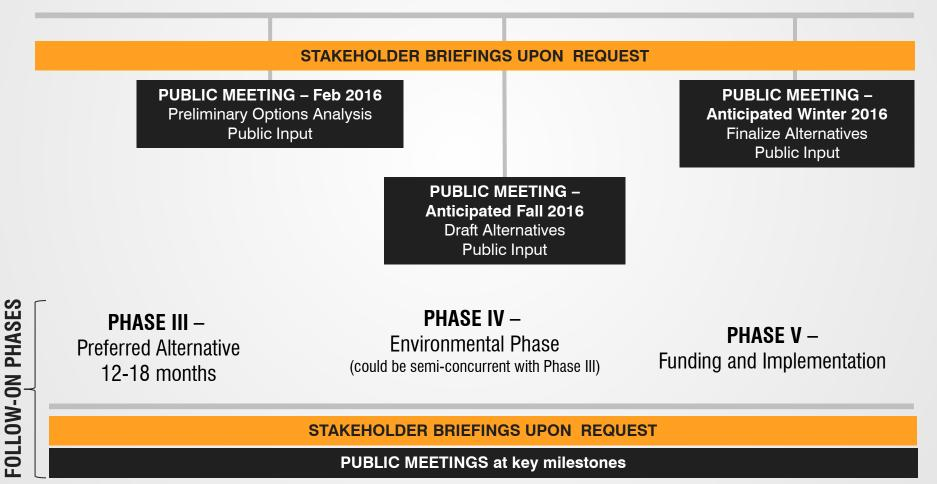
COMMUNITY ENGAGEMENT - HOW CAN YOU PARTICIPATE?



TIMELINE & NEXT STEPS

PHASE I – Preliminary Options Analysis June 2014-Feb 2016

PHASE II – Alternatives Development 9-12 months



THANK YOU www.sf-planning.org/rab

Study Manager Susan Gygi, PE



